
# Connected people, then and now

XX


**Exhibition Magazine** 

M









By Corinne Hofman, Jorge Ulloa Hung & Tibisay Sankatsing Nava

## Introduction



Corinne Hofman is the corresponding project leader of ERC-NEXUS 1492. Her research is highly multidisciplinary and centers around mobility and exchange, colonial encounters, and inter-cultural dynamics. Her projects aim to contribute to the valorization of heritage in the culturally and geopolitically diverse Caribbean.



Jorge Ulloa Hung is a researcher in the NEXUS1492 project, Museo del Hombre Dominicano and INTEC. He studies changes in material culture in relation to social and cultural landscapes, as well as indigenous legacies in current Caribbean cultures.



Tibisay Sankatsing Nava is the project coordinator of the international Caribbean Ties exhibition. She focuses on co-creation and the co-production of research. The colonization of the Americas is one of the most transformative but neglected episodes in world history. The Caribbean was the port of entry to a universe of wealth that allowed for the construction of the largest colonial empire of the 16th century. The indigenous peoples of the Caribbean were the first in the Americas to have suffered the impact of Spanish invasions.

The Caribbean was the first place where Amerindian-African-European intercultural dynamics were played out. Particularly in the Greater Antilles, the Spanish experimented and developed strategies of conquest which turned out to be essential to the gradual expansion of their control over the rest of the continental Americas. Although indigenous Caribbean peoples were at the center of the first waves of contact, they became largely invisible within colonial narratives. Instead, these narratives shifted their attention to the growing conflict between colonial powers, the emergence of the plantation system, and the consequent intensification of the African slave trade.

The marginalization of Caribbean indigenous peoples in colonial narratives, in contrast to the 'great' civilizations of the Maya, Inca and Aztec, has obscured the important role and impact of the first peoples of the region throughout the history of colonization. This has been further exacerbated by the strong divide that exists between pre-colonial archaeology and investigations of the colonial period, and has clearly led to the disregard of indigenous cultural legacy in today's multicultural Caribbean society.

NEXUS1492: New World encounters in a globalizing world is a project funded by the European Research Council and is based upon many years of research and mutual collaboration with partnering institutions throughout the Caribbean. The project addresses the impacts of colonial invasion, exploitation, and the transformation on Caribbean cultures and societies. Furthermore, the project seeks to increase the historical awareness, protection, and safeguarding of the tangible and intangible heritage of the Caribbean region.

This transdisciplinary project brings together international researchers, institutes, NGOs, governmental organizations, and local communities. It addresses major themes, including transformations in landscapes, health, foodways, funerary practices, migration, mobility and exchange, and material culture repertoires. It also focuses on oral traditions, the resilience of indigenous cultural and religious practices, legislation, heritage management, museum collections, and education.

"The exhibition focuses on the connections between past and present indigenous cultures and our current multi-ethnic communities."

> NEXUS1492 uses cutting edge methods and techniques (e.g. ancient DNA, isotope, paleobotany, use-wear analysis, forensic studies, remote sensing, and network science) and develops new analytical tools to understand the transformation of indigenous cultures and societies at the advent of the European invasion. Knowledge exchange and public outreach are at the fore of NEXUS1492. The project also aims to contribute to the current societal debates on decolonization, inter-cultural dynamics, inclusivity, social cohesion, identity, and climate change.

Sardo Sutherland, Kalinago from Saint Vincent, participating in the experimental construction of the Argyle village on Saint Vincent in 2016. Photo: Menno Hoogland.

The present exhibit - Caribbean Ties, Connected People Then and Now - is a joint effort that reflects the complex diversity that existed in the Caribbean archipelago before the arrival of Europeans and which remains a vibrant reality in the region today. The exhibition is developed through international collaboration with over 20 partners across the Caribbean and Europe. The main themes, presented internationally in museums and community centers across the region, are expanded with locally relevant content in each country. The design of the exhibition is a state-of-theart modular concept, which allows each host partner to select the appropriate module for their space constraints, local context, interests and budget.

Caribbean Ties features the results of the latest scientific research undertaken by the NEXUS1492 project. Combining local, regional, and global perspectives, the exhibition focuses on the connections between past and present indigenous cultures and our current multi-ethnic communities, and as such explores the living and current impact of indigenous heritage

The exhibition opens in 2019 across 15 Caribbean and European nations. It is presented in Spanish, English, French, Dutch, Creole, and Papiamento. The structure of the exhibit follows a narrative over four interrelated themes:

1. Multicultural landscapes, 2. Travel, migration, exchange, 3. Changing diets and beliefs, and 4. The future of the past.

With the present exhibition, the NEXUS1492 team and partnering institutions hope to engage the general public and contribute to the consciousness and safeguarding of an indigenous heritage which is shared by all of us.

Construction of an indigenous house at the archaeological site of Argyle with members of the Garifuna community from Greiggs. Cayo village, Argyle, Saint Vincent. Photo: Menno Hoogland.

## Caribbean Ties

The Caribbean is home to over 40 million people. Every island and the neighboring mainland has their own languages, traditions, and landscapes.

migration and exchange.

in Caribbean life today

Between 8000 and 6000 years ago, the first indigenous peoples, also known as Amerindians, moved from South and Central America into the islands. Thereafter, the archipelago was populated by communities related to each other through family and social networks of travel,

When Christopher Columbus landed in the Bahamas in 1492, a brutal history of colonization began. The indigenous societies were dramatically uprooted, their peoples were enslaved and exposed to war, disease and involuntary mass relocation. The exploitation of the Caribbean helped transform Europe into the world's economic and political center of power. New relationships were created from the mix of Amerindians, Europeans, enslaved Africans, Jewish people and later indentured laborers from Asia. This is the origin of today's multicultural Caribbean.

Scientific research reinforces the importance of the Caribbean for world history. Archaeology and the study of contemporary cultural practices highlight the indigenous voices. This heritage remains vibrantly present

> **Caribbean Ties invites** you to explore the role that the indigenous peoples of the Caribbean played in global history and continue to play today.



## Multicultural landscapes

The indigenous Caribbean was inhabited by peoples who spoke Arawakan and Cariban languages, with loan words from Warao, Tol, and Chibchan and Tupian languages. The European colonizers and later scientists used names such as Arawak/Taíno and Carib to erroneously label the peoples of the islands as peaceful versus warlike. But we know now that these labels, still present in schoolbooks, are incorrect and misleading.

> During colonization, indigenous peoples from Central America and the mainland Caribbean were translocated and enslaved. Together with the displaced population of the islands and enslaved Africans they were forced to work in the pearl fisheries and goldmines, and made to cultivate fields and build towns and forts for the Spanish colonial enterprise.

According to scientific research, more than 20% of the indigenous peoples in the Caribbean were not born on the islands where they were buried. Just like today, migration was

always an important

part of Caribbean life.


There are many indigenous words that we still use today. Think of originally Arawakan words like hurricane, canoe, barbecue, and hammock, or Cariban words such as papaya and morrocoy (turtle).

Did Columbus discover the Americas? The word 'discovery' is still used today, as if this region and its peoples did not exist before Europe found out about them. Its continued use neglects the perspective of the indigenous peoples already living in the region for thousands of years.

Indigenous societies were gradually destroyed and their social networks disrupted. However, survivors resisted and managed to integrate into the colonial system. The indigenous world is still remembered and forms a shared legacy within today's multicultural landscape.

The Caribbean islands served as a base for anti-colonial resistance by their indigenous inhabitants. In the Lesser Antilles for example, the mountains of Dominica provided refuge for the indigenous people escaping the brutality of the early colonists. Today, the largest indigenous population in the Eastern Caribbean, the Kalinago, lives on Dominica.

In this exhibition, the word 'indigenous' is used to refer to the diverse groups of people who lived in the region before European invasion. Indigenous is also used for the peoples who continue to identify themselves as descendants of these groups today.



Afro-Caribbean potter Ms. Sandra making a traditional cooking pot with clay coils in Morne Sion, Saint Lucia. Photo: Katarina Jacobson.

By Marlieke Ernst, Andrzej Antczak, Katarina Jacobson & Floris Keehnen

## **RESEARCH HIGHLIGHT Pottery styles** and transculturation

Left: Marlieke Ernst studying traces on pottery. Photo: Marlieke Ernst.

Right: Traces on a pot seen through a lens. Photo: Marlieke Ernst.





Katarina Jacobson from Guadeloupe studying archaeological pottery in the laboratory of Loma de Guayacanes, northern Dominican Republic. Photo: Menno Hoogland.



We study the incorporation and transformation of cultural and material elements by looking at late precolonial and early colonial ceramics. We analyze what kind of ceramic objects were exchanged and how they were integrated into colonial societies. We study both the stylistic appearance of the pots as well as how they were made by looking at the manufacturing traces. To do this we use archaeological methods and approaches combined with information from historical sources and contemporary potters who still often preserve indigenous knowledge.



Top: Excavations at the site of El Flaco in the northern Dominican Republic in 2013. Photo: NEXUS1492.

Bottom: Excavations carried out in 2014 by the Departamento Centro Oriental de Arqueología at the Managuaco archaeological site, Cuba. Archaeological evidence was found here related to a colonial hacienda (estate) where indigenous peoples lived and worked. Photo: Roberto Valcárcel Rojas.



By Eduardo Herrera Malatesta, Jorge Ulloa Hung, Till Sonnemann, Joseph Sony Jean & Roberto Valcárcel Rojas

## **RESEARCH HIGHLIGHT**

Joseph Sony Jean from Haiti

carrying out an archaeological

survey in the Département du

Nord-Est, Haiti. Photo:

Till Sonnemann.


## Indigenous landscape research in the northern Caribbean

Our research focuses on exploring indigenous landscape transformations following the process of Spanish colonization. However, beginning with the early Spanish chronicles of the 16th century, most accounts about precolonial populations are biased narratives produced by European outsiders. This is also the case throughout the historiography of the 18th and 19th centuries and the archaeology of the early 20th century. To overcome this problem, we combine regional archaeological research, a comparative study of early Spanish chronicles, and advanced digital methods. This combined approach generates archaeological and historical data to develop new hypotheses about inter-community and inter-island connections and to create a less biased image of the indigenous landscape and its transformation after 1492.





Ray Antoine from Grenada excavating at the archaeological site of El Carril, AD 1000-1400, northern Dominican Republic. Photo: NEXUS1492.



Traditional basketry (macuto) using leaves of the guano palm, community of Mamey in the Cordillera Septentrional, Dominican Republic. Photo: Corinne Hofman.

By Roberto Valcárcel Rojas, Corinne Hofman, Jorge Ulloa Hung, Marlena Antczak, Joseph Sony Jean, Eduardo Herrera Malatesta & Till Sonnemann.

## **RESEARCH HIGHLIGHT** Indigenous legacies

It is still possible to observe the persistent traces of indigenous ancestry among individuals in present Caribbean populations. By conducting archaeological investigations at early colonial sites, studying historical accounts from the first European travelers, and carrying out ethnographic research in presentday communities, we can unravel the wealth and complexity of the region's Amerindian heritage. Today, this heritage is reflected through language, healing and religious practices, foodways, and economic and cultural activities, as well as through popular legends.



Haitian fisherman using traditional canoe, Département du Nord, Haiti. Photo: Joseph Sony Jean.

# Travel, migration, exchange

The indigenous peoples travelled in dugout canoes across the Caribbean Sea, visiting each other to maintain social ties. They exchanged marriage partners, foods, basketry, pottery, beads, pendants, stone tools, and ideas. Gold ornaments, foodstuffs, cotton, and exotic birds were the first items that were bartered with the Europeans for beads, bells, bowls, glass, metal tools, and textiles.

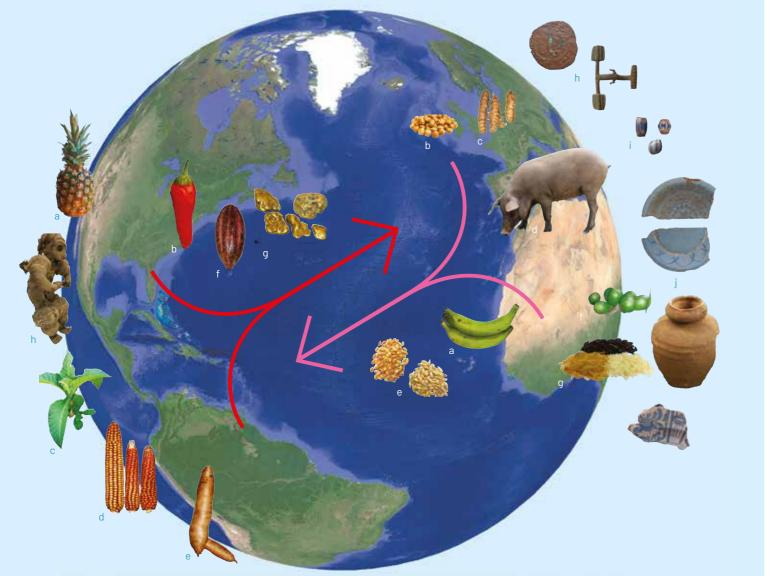
> Mixed object styles, foodways, and even new landscapes emerged from this interface of cultures. In early colonial times the Caribbean served as a way to move the riches from America to Europe. European goods were taken to the Americas and sold. From Africa, people were violently removed and brought to

The sea connected indigenous communities on different islands. Often, a community was more closely linked with people living on nearby coasts on different islands than with the communities on the opposite side of the

same island.

Indigenous peoples exchanged objects across the region. Check the contents of your pockets or bag. How many different countries do these objects come from?

From 1492 onwards, a movement of peoples and goods began between the Caribbean and Europe.



Map of the world showing the flow of goods between the Caribbean, Europe, and Africa. Plants, animals and goods, but also people and diseases, were transported across the Atlantic Ocean from 1492 onwards.

From the Americas to Europe: (a) pineapple, (b) chili pepper, (c) tobacco, (d) maize, (e) manioc, (f) cocoa, (g) gold, ore and objects, (h) religious objects, but also enslaved indigenous peoples.

From Europe and Africa to the Americas: (a) banana, (b) chickpeas, (c) turmeric, (d) pig, (e) wheat and barley, (f) coffee, (g) rice, (h) metal objects, (i) glass beads, (j) European ceramics, but also infectious diseases, enslaved Africans, and the Christian faith.


the Caribbean. This was the beginning of one of the largest forced migrations in history. In geographical and commercial terms, the world became interconnected, with the Caribbean as the port of entry for the colonization of the American continent.



By tracing the movement of objects between communities, archaeology shows that the indigenous peoples had extensive and region-wide relationships.



This exhibition is based on the latest research results, achieved using state-of-the-art scientific methods and techniques from archaeology, isotope geochemistry, genetics remote sensing, forensic science, network science, and heritage studies.



Top: Gareth Davies and Laura Font preparing human teeth samples for isotope analysis in the mass spectrometry lab at the Free University, Amsterdam. The study of strontium isotopes offers new perspectives to better reconstruct the migration and mobility of indigenous peoples in the Caribbean. Photo: Advalvas, VU magazine.

Bottom: Using optical microscopy, Thomas Breukel studies a stone axe excavated in the northern Dominican Republic. Photo: Leiden Laboratory for Material Culture Studies.

By Catarina Guzzo Falci, Thomas Breukel, Alice Knaf & Gareth Davies

## **RESEARCH HIGHLIGHT**

By analyzing the material characteristics of objects or artifacts, we can trace the past interactions between different societies and with their natural environment. The geographic source of the objects' raw materials can be determined by identifying the precise mineral elements composing each object, through geochemical characterization. We take small samples of the material that are invisible to the eye using a portable laser to avoid damaging the artifact. With the information from these samples, we assess the exchange networks linking communities throughout the Caribbean.


By studying these imperceptible traces of surface wear, we can also uncover cultural preferences that different peoples may have had in making and using these objects. We combine optical microscopy and experimental archaeology to understand how artifacts were produced and used. By integrating all these approaches, we reconstruct the biographies of artifacts.



Jadeitite axes found at many archaeological sites in the islands (AD 600-1492). Jadeitite occurs naturally in northern Dominican Republic, Cuba, Guatemala and possibly in northern South America. Photo: NEXUS1492.

## **Exchange of objects**





By Hannes Schroeder & Jason Laffoon

## RESEARCH HIGHLIGHT People on the move

Sample preparation for ancient DNA work at the Center for GeoGenetics,Copenhagen. Photos: Center for GeoGenetics. The original inhabitants of the Caribbean were a people on the move. We can reconstruct their movements using scientific methods, such as isotope or ancient DNA analysis. Isotope analyses of dental enamel can be used to determine whether an individual migrated during their lifetime and where they originated from, while ancient DNA analysis provides information on their genetic ancestry, kinship ties, and geographic origins.



Beads and amulets from semi-precious stones found at many archaeological sites on Puerto Rico and the Lesser Antilles (400/200 BC- AD 600). Semiprecious stones such as carnelian, turquoise, amethyst, serpentine, nephrite, and jadeitite occur naturally on certain islands of the Antilles and in parts of the mainland and were exchanged either as a raw material or as finished objects. Photo: NEXUS1492.



By Lewis Borck, Emma Slayton & Ulrik Brandes.

## RESEARCH HIGHLIGHT Social relationships, trade, and travel



We analyze archaeological data that reveals where people, their objects, and their ideas originated. We analyze this data using network science and statistical models that help us to better understand how people and objects in the Caribbean were connected. We refine these models by recreating movement throughout the archipelago. For example, we determine how difficult it is to travel between islands by modeling changing wind patterns, tides, and currents throughout the year. We combine all of this information to improve our understanding of how people, the objects they created, and the foods they grew tied the Caribbean together in a complex web of interactions through time.

Map of the Caribbean showing human mobility and the exchange of goods and ideas from 8000 years before present to 1492. Map: Menno Hoogland. A wide range of edible plants, mostly crops from the South American continent, were produced, prepared, and eaten. These were consumed together with a diversity of wild animals. During colonial times plants and animals from Europe and Africa were incorporated into Caribbean diets. Photos: Jaime Pagán-Jiménez.



#### Indigenous Caribbean food plants

- 1. Sweet potato
- 2. Coontie
- 3. Maize
- 4. Manioc(cassava)
- 5. Sweetcorn root
- 6. Yampee
- 7. Cocoyam
- 8. Arrowroot
- 9. Common bean
- 10. Squash
- 11. Sea grape

### Indigenous fruit trees and herbs used for culinary purposes and to make objects

- 12. Calabash
- 13. Annatto
- 14. a. Sweet chili pepper
- b. Chili pepper
- 15. a. Yellow sapoteb. Mammee sapota
- 16. Soursop
- 16. Soursop
- 17. Pineapple

### Plants from Europe, Asia, and Africa introduced since early colonial times 18. Plantain

- 19. Guinea yam
- 20. Pigeon pea 21. Chickpea
- 22. Coconut 23. Rice
- 24. Lentil
- 25. Coffee

Indigenous plants used for making domestic and ritual objects and medicines 26. Roughbar lignum-vitae

- 26. Roughbar lighum 27. Cohoba
- 28. Tobacco

## Changing diets and beliefs

Indigenous Caribbean peoples lived in villages of various sizes, sometimes with courts or plazas. Communities were located inland or near the seashore where they had access to a variety of foods and raw materials for making objects for daily use. Their deities were everywhere. People communicated and negotiated with them about crops, water, animals, weather conditions, health, and also war.

> During early colonial times, diets changed dramatically. Pigs, for example, were introduced by the Europeans and rapidly became part of the indigenous cuisine. Caribbean crops, like cassava, sweet potatoes, maize, and chili peppers, are foodstuffs that were transported to and adopted in Europe and the rest of the world. Some of these, however, were also crucial for the colonizing expeditions into the rest of the archipelago and the surrounding continent.



Did you know that there is a lot of indigenous ingredients to be found in famous international cuisines and traditions? Can you imagine the world today without potatoes, chili peppers and even cocoa (chocolate)?



Caribbean thousands of years ago. During European invasion, this spice was spread from the islands out to Europe, Africa, and Asia, quickly becoming a key culinary item in Southeast Asian cuisine. Spanish colonization suppressed the indigenous religious practices in favor of Christianity. Traditional indigenous deities were transformed and integrated into new belief systems. The result was the emergence of a mixture of Amerindian, European, and African religious practices. They are still strongly reflected in presentday rituals and folk medicine.



How do we know what indigenous peoples ate? Sometimes, there is left-over food stuck to excavated pots, bowls, mortars and human teeth found by archaeologists. When we look at these objects under the microscope, we can find small traces of the ingredients used by indigenous peoples. The indigenous peoples of the Caribbean share traditions. Narratives about the Mother of the Water in Cuba and a mysterious serpent with a diamond in its forehead in the Dominican Republic show similarities with a Great Serpent from Dominica, a divine being who gifted the Kalinago with charm plants.





By Jaime Pagán-Jiménez, Zara Ali, Andrew Ciofalo & Jason Laffoon.

## RESEARCH HIGHLIGHT Changing diets and beliefs: foodways

Indigenous Caribbean societies invested a considerable amount of time in securing and producing their food. The complex interplay among cultures, societies, and their respective environments influenced both the diversity of Amerindian foodways and the multiple approaches we use to study them. The recovery and identification of plant residues and animal remains, together with other specialized studies of human burials using isotope chemistry, dental wear, and pathologies, have contributed new insights into Caribbean sociocultural dynamics, within which unique culinary cultures have played a key role.





Process of preparing guáyiga/marunguey rolls. The skin is scrapped off the tuberous trunks of the Zamia plant (1). The trunks are grated (2), formed into balls (3) and left to rot. Then, rolls are wrapped in cana leaves (Canna indica)(4) and cooked. Ethno-experimental work. Photo: Jaime Pagán-Jiménez.



Top: Dominican filmmaker Pablo Lozano documenting oral legacies with José Sadi Cabrera Jiménez in the northern Dominican Republic in 2018. Photo: Tibisay Sankatsing Nava

Bottom: Collection of information in a rural community in eastern Cuba. Photo: Roberto Valcárcel Rojas.

By Jorge Ulloa Hung, Jana Pesoutova & Roberto Valcárcel Rojas

## **RESEARCH HIGHLIGHT Oral histories**

In the Caribbean, oral traditions are one of the most important ways of transmitting knowledge and histories. Their recovery and study are essential in order to recognize their value and to understand the human interconnections among distinct local groups sharing different ancestries. Oral traditions reveal resilient connections and strong cultural links running through the shared cultures with their deep-rooted ancestral origins. Through interviews, text research and ethnographic work, we uncover oral myths and legends woven through healing landscapes, the sacredness of caves and water sources, the selection of places and materials to build houses, as well as a variety of rituals, crafts, and economic interactions. The study of oral traditions is also essential in engaging with communities and understanding past indigenous lifeways in combination with archaeology.



Present-day home altar in the northern Dominican Republic, showing influences from Amerindian, African, and Christian belief systems. Photo: Pablo Lozano.



Excavations at El Carril, northern Dominican Republic in 2018. Photo: NEXUS1492

By Menno Hoogland & Hayley Mickleburgh

## **RESEARCH HIGHLIGHT Funerary practices**

Funerary practices provide important clues about the interaction between the living and the dead. The dead may be interred inside or outside the house, in raised earthen mounds, in communal spaces, or sometimes outside the settlement or in caves. As funerary archaeologists, we study the position of the skeleton and the articulation of the different bones in the grave to understand how the body was treated in death. Forensic studies help us understand the process of decay of the soft parts of the body, and how the bones subsequently become displaced within the grave. The pattern of displacement of the bones tells us if the deceased individual



Forensic archaeologist Hayley Mickleburgh investigates how the position in which someone is buried can influence the decomposition on a body farm in Texas. Photo: Hayley Mickleburgh.

was buried in a seated position, or on his/ her back, side, or face down, and whether the burial pit was filled with soil at the time of placement, or left open for a while. The position of the bones can also inform us whether the body was mummified when placed in the pit. On many islands, we have observed that long bones and skulls were taken from the grave after the body had decayed to a skeleton. This practice, which was also described by early European chroniclers of the late 15th through the 17th centuries, is probably related to ancestor worship among the indigenous people. After the imposition of Christianity, such customs rapidly disappeared.



Excavations at El Flaco, northern Dominican Republic in 2016. Photo: NEXUS1492.



## The future of the past

Indigenous traditions and knowledge are still very much present in daily life across the Caribbean, more than schoolbooks make us believe. This strongly counters the ideas of displacement and disappearance of the indigenous people. It connects us with a history that from its beginnings has been much more diverse and complex than that offered by conventional narratives.

> Archaeology is an important means to unravel the unwritten indigenous histories and increase awareness about the past. The Caribbean archaeological record is threatened by natural and human impacts. Archaeological sites are looted for artifacts that are sold to local collectors and tourists.

Indigenous heritage was transformed due to the colonial invasion and is still vibrantly present in Caribbean life today. Explore the exhibition carefully and ask yourself: Which elements of indigenous heritage can you recognize in your daily life?


"Indigenous peoples of Suriname and their living environment are severely under threat. The government and industry aim to prospect for natural resources in the interior. Non-Governmental Organisations endeavour to protect indigenous territories."

**Caribbean indigenous** houses had secure foundations and support posts, combined with light materials, and looked much like the shape of this exhibition structure. These houses would probably have resisted tropical storms, and would have been easy to rebuild when damaged.

Construction activities, sand mining and large tourist development projects accelerate coastal erosion. Legislation can help to protect our heritage under threat. Let us start today to secure the future of the past!



"While the struggle for Kalinago indigenous people's rights has shifted over the years, politically we have made progress with better representation. We are still disadvantaged without the financial facility to assist our economic development despite all the training that we receive. And our young people still have to go outside the Territory for secondary education which is another challenge for the maintenance of our culture. At that age (12), the mind is vulnerable to the adoption of other influences. We have recognized this as a serious problem."



Indigenous site of El Flaco, northern Dominican Republic, then and now. Stratigraphy of a mound dating to AD 1100-1500, with a present-day house on top. Photo montage: Buro M2R.

#### By Corinne Hofman & Menno Hoogland

## **RESEARCH HIGHLIGHT El Flaco**

The site of El Flaco (AD 900-1490) is located in the northwestern Dominican Republic, at the foot of the Cordillera Septentrional. In 1494, Columbus passed through here while crossing the northern mountain range of Hispaniola and saw the Cibao Valley (the "Valley of Gold") for the first time. The typical indigenous village layout in this region consists of leveled areas with round houses between 4 and 9 meters in diameter. This type of settlement is often surrounded by earthworks, and multi-functional mounds with a height of about 2 meters. It was on these mounds that the inhabitants planted their crops, cooked their meals, disposed of their garbage, and buried their dead.



Still from drone footage of the archaeological excavation of El Flaco in 2014. Photo: Till Sonnemann.

## **Featured excavation:**



Top: Corinne Hofman from Leiden University and Alec Charles from Grenada, rescue archaeological remains at the Sauteurs Bay site, Grenada, after the coastal erosion caused by both human and natural factors, including storm tides associated with Hurricane María, 2017. Photo: Sébastien Manem.

Bottom: Severe coastal erosion at the Brighton site, Saint Vincent. Sand mining activities have increased erosion over the past decades. Photo: Tibisay Sankatsing Nava.



### By Corinne Hofman & Menno Hoogland

## **RESEARCH HIGHLIGHT**

Ever since they occupied the archipelago 8000 years ago, Caribbean communities have been confronted with severe natural catastrophes such as sea level rise, coastal erosion, droughts, hurricanes, earthquakes, and volcanic eruptions. These phenomena stimulated the Amerindian settlers to anticipate, respond, and adapt their lifestyles over time. People moved further inland, built hurricane-proof houses, and took shelter in caves. Throughout our projects, we aim to understand how people reacted and adapted to these phenomena. Together with local stakeholders, we also look at ways to protect their legacies from current climatic challenges as well as from human impacts.

Human and natural damage recorded in 2009 at Lavoutte, Saint Lucia. The white tags mark the locations of damaged burials next to tire tracks. Photo: Menno Hoogland.



## Heritage under threat



Excavations at the site of La Poterie, Grenada. Photo: Menno Hoogland.

By Corinne Hofman & Menno Hoogland

## **RESEARCH HIGHLIGHT Featured excavation:** La Poterie

The site of La Poterie faces the Atlantic Ocean on the northeast coast of the island of Grenada. From the late 15th through the early 17th centuries, this village was inhabited by a Kalinago community. Their pottery, utensils, and ornaments show that they interacted with people in the Greater Antilles and the South American mainland. During the early colonial period, the Lesser Antilles saw a fusion of different peoples, some of whom had fled to the islands to escape the Spanish invasion and European colonization. The Kalinago people fought and resisted the colonizers, but also traded with them, as evidenced by the European artifacts that were found at La Poterie.



Tivoli RC school visit to the archaeological site at la Poterie. Tivoli, St. Andrew, Grenada, 2017. Photo: Menno Hoogland.

Top: Private collection, Laguna Salada, Dominican Republic. Photo: Menno Hoogland

Middle: Barana autê, Kalinago territory, Dominica. Photo: Menno Hoogland

Bottom:

Santa Rosa First Peoples' community center, Trinidad. Photo: Corinne Hofman







By Mariana Françozo, Csilla Ariese & Arlene Alvarez

## RESEARCH HIGHLIGHT

In our studies, we look at museums and community dynamics exploring practices of engagement, collection management, and outreach. In the Caribbean, we visited 195 museums of different kinds across the region. We reviewed their exhibitions and documented how they engage with local communities. We also analyzed the archaeological collections of 59 museums in Europe. We consulted their catalogues and collections to gain an overview of the Caribbean objects held in European museums. Our research relied primarily on museum visits and interviews with museum staff and communities. We have created databases and maps to visualize our results and make them available for local institutions in the Caribbean.



Mind's Eye. The Visionary World of Miss Lassie, Grand Cayman. Photo: Csilla Ariese.



Irvince Auguiste (Kalinago Territory, Dominica) and Corinne Hofman (Leiden University, The Netherlands) interpreting postholes of the indigenous houses at the archaeological site of El Flaco, northern Dominican Republic. Photo: NEXUS1492.

#### By Amy Strecker

#### **RESEARCH HIGHLIGHT**

## Revival, recognition, restitution: indigenous rights in the eastern Caribbean

We analyze the role of international law as related to the land, to its legal status, and to the cultural heritage of indigenous communities in the Eastern Caribbean. Moreover, our research illustrates not only how the law has impacted negatively (as a tool of Empire) upon indigenous peoples in the past, but also how the law can be instrumental (as a vehicle for change) in re-appropriating indigenous space today. This is especially so in the islands of Dominica, St. Vincent and Trinidad, where descendant communities have actively contested negative stereotypes, reasserted their presence, and have successfully agitated for their human rights in the postindependence era.




Symposium Caribbean Connections (2016) with speakers and participants from indigenous communities in Dominica, St. Vincent and Suriname. Photo: NEXUS1492.

## Researchers

Corinne Hofman Gareth Davies Ulrik Brandes

Alice Knaf Amy Strecker Andrzej Antczak Andy Ciofalo Angus Martin Angus Mol Anneleen Stienaers Arelis Arocho Montes Arie Boomert Arlene Alvarez Bert Neyt Catarina Guzzo Falci Darlene Weston Eduardo Herrera Malatesta Eldris Con Aguilar Eloise Stancioff Emma de Mooij Emma Slayton Esther Plomp Finn van der Leden Floris Keehnen Gene Shev Habiba Hannes Schroeder Hayley Mickleburgh llone de Vries Isabella von Holstein Jaime Pagán-Jiménez Jan Christoph Athenstädt Jana Pesoutova Janne Koornneef Jason Laffoon Jimmy Mans Jorge Ulloa Hung

Joseph Sony Jean Julijan Vermeer Katarina Jacobson Kirsten Ziesemer Lewis Borck Maribel Adame Valero Marlena Antczak Marlieke Ernst Maroussia Favre Menno Hoogland Mereke van Garderen Noa Corcoran-Tadd Patrick Degryse Pauline Kulstad Roberto Valcárcel Rojas Samantha de Ruiter Simone Casale Termeh Shafie Tibisay Sankatsing Nava Till Sonnemann Thomas Breukel Tom Brughmans Viviana Amati Wouter Kool Zara Ali



Indigenous family of La Caridad de los Indios village in the region of Yateras, Guantánamo province, Cuba. Photo: Caroline Glasius-Nyborg.

## Colophon

With special thanks to the indigenous communities, local individuals and island communities, governmental institutions, NGOs, museums, and international research facilities with whom we have collaborated in the NEXUS1492 project and in the preparation of this exhibition and magazine.

### Content

NEXUS1492 and partners in the exhibition

**Design and production magazine** Marta Klement (buromillennial.nl, HRG)

**Design and production exhibition** Buro M2R & Floor Houben

### Coordination:

Emma de Mooij, Arelis Arocho & Tibisay Sankatsing Nava

### Text:

Corinne Hofman, Jaime Pagán-Jiménez, Jorge Ulloa Hung, Roberto Valcárcel Rojas, Arlene Alvarez & Tibisay Sankatsing Nava. See research highlights for individual authors.

### Editing and translations:

Corinne Hofman, Arie Boomert, John Angus Martin, Gene Shev, Juan Tineo, Jason Laffoon, Lewis Borck & Noa Corcoran-Tadd (English); Jaime R. Pagán Jiménez, Jorge Ulloa Hung, Roberto Valcárcel Rojas, Arlene Alvarez, M. Magdalena Antczak, Juan Tineo & Eduardo Herrera Malatesta (Español); Katarina Jacobson, Joseph Sony Jean, Benoit Bérard, Marie Kolbenstetter & Sébastien Manem (Français); Arie Boomert, Menno Hoogland, Corinne Hofman, Emma de Mooij & Anne-Marie Boer (Nederlands); Julie Thode & National Archaeological Museum Aruba (Papiamento); Hector Poullet, Robert Chilin & Patrick Ufens (Créole Guadeloupe) & Joseph Sony Jean (Créole Haiti).

### Technical support:

Wouter Kool & Finn van der Leden

Photography:

See images for photo credits.

### Publishing

Caribbean Ties Exhibition Magazine. 2019.

## **Exhibition partners**

#### Aruba

National Archaeological Museum Aruba & Fundacion 1403

Barbados Barbados Museum & Historical Society

Bonaire The Island Government of Bonaire

#### Cuba

Cisat, Ministerio de Ciencia, Tecnología y Medio Ambiente & Museo La Periguera, Centro Provincial de Patrimonio Cultural de Holguín

#### Dominica

Kalinago Territory & Ministry of Kalinago Affairs

#### **República Dominicana**

Centro León, Museo Regional Altos de Chavon & Museo Del Hombre Dominicano, Instituto Tecnológico de Santo Domingo (INTEC), Ministerio de Cultura de la República Dominicana, Patrimonio Monumental & Embassy of the Kingdom of The Netherlands.

### Grenada

Caribbean Art Project

#### Guadeloupe

Musée départemental Edgar Clerc, Conseil départemental de la Guadeloupe & Association Ai-ti

#### Haiti

Bureau National d'Ethnologie & Ministère de la Culture

Martinique Université des Antilles

Nederland Museon & UNESCO National Committee the Netherlands

**Puerto Rico** Museo de las Américas

Saba SABARC

St. Eustatius SECAR. CNSI & Historical Foundation

St. Maarten SIMARC

St. Vincent and The Grenadines Ministry of Tourism, Garifuna Heritage Foundation & National Trust

#### Suriname

Anton de Kom Universiteit van Suriname, Directoraat Cultuur, VIDS & Stichting Surinaams Museum

#### Trinidad and Tobago

The National Trust, The National Archives, The National Museum of Trinidad & Tobago, & The Santa Rosa First Peoples Community

#### ERC Synergy NEXUS1492 Team 2013-2019

Leiden University, Vrije Universiteit Amsterdam, Konstanz University

With special thanks to the NEXUS1492 global collaborators: https://www.universiteitleiden.nl/ nexus1492/about/partners



The research leading to these results has received funding from the European Research Council under the European Union's Seventh Framework Programme (FP7/2007-2013) / ERC grant agreement n° 319209.









Barbados Museum & Historical Society

Ó

OPENBAAR LICHAAN

BONAIRE



Université des Antilles











**NS** 











CION







SIMARC







SINT MAARTEN







SANTA ROJA FIRST

Universität Konstanz





















St. Eustatius





Reino de los Países Bajos









Netherlands Organisation for Scientific Research

Wayuu women living in Aruba, standing in front of an indigenous cance which they donated to the National Archaeological Museum of Aruba. The Wayuu are originally from La Guajira, Colombia. Photo: Harold Kelly.

111

· 22· 22